

### FIWARE-based Public Transportation use case from Tecnológico de Monterrey



### **Dr. Nestor Velasco Bermeo**

Transportation Super Action Cluster December 12th 2017



### Agenda

- Tecnológico de Monterrey in Numbers
- FIWARE + Tecnológico de Monterrey
- Smart Cities application: Smart Mobility
  - Goal
  - Components
  - Trials
- Questions



### **Tecnológico de Monterrey in Numbers**



## Tecnológico de Monterrey

Prescence	Alumni	Faculty
<b>31</b> Campus	•Total: 96,211 •10,458	<b>Total: 10,117</b> <ul> <li><b>2,207</b> Full time</li> </ul>
<ul><li>22 International Offices</li><li>28 Civil Associations</li></ul>	Graduate •242,438 Alumni •raduate 242,438	<ul> <li>7,910 lecturers</li> <li>1,500 Researchers</li> </ul>



### **FIWARE + Tecnológico de Monterrey**



# Tecnológico de Monterrey + FIWARE

Tecnológico de Monterrey is actively participating in 3 FIWARE related proyects:

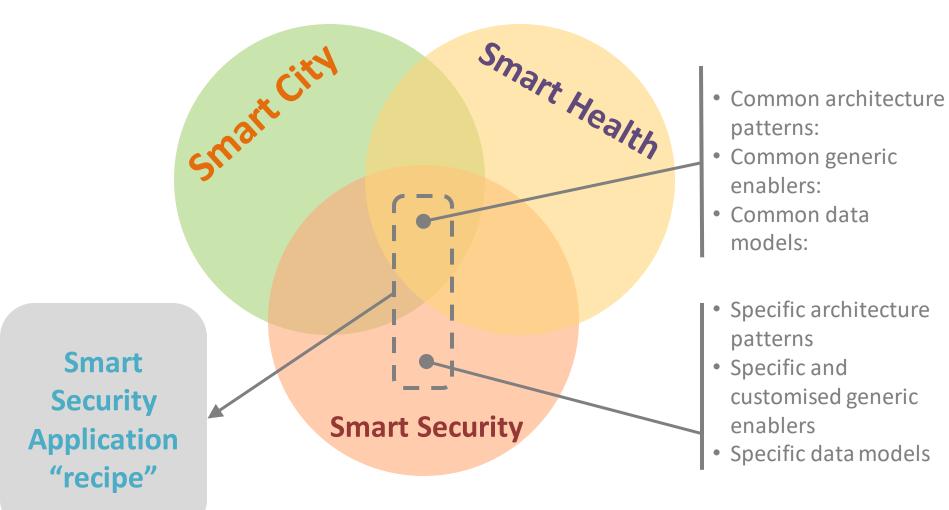




### **Smart Cities: Smart Mobility**









### **Smart City**

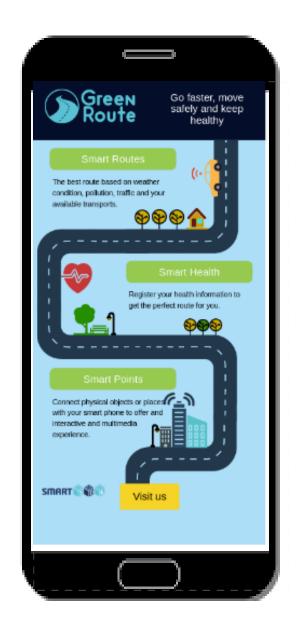




### Goals

Green Route focuses on supporting the citizen's mobility in high polluted cities, like Mexico City, aiming at improving their life quality and fostering environmental friendly behaviors.

The main goal is to help the final user determine the best route to follow to reach a destination, taking into account the user's profile (such as health conditions) along with additional aspects such as environmental conditions, preferred means of transportation, events, etc.





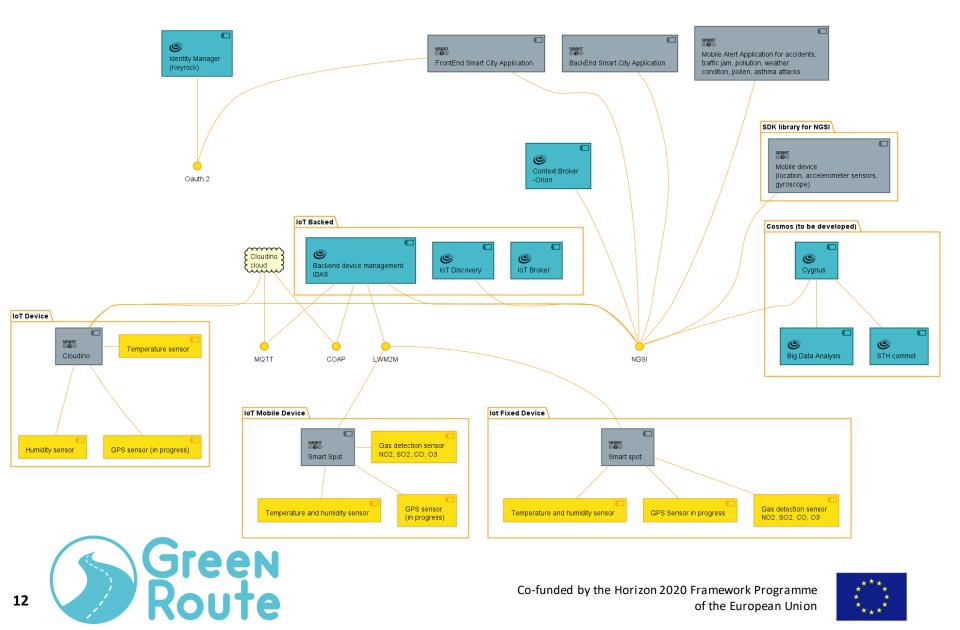
## **Component Overview (FIWARE)**

- Identity Manager (KeyRock)
- Context Broker (Orion)
- Device Manager (IDAS)
- IoT Discovery
- IoT Broker
- Quantum Leap
- Smart Spot (Pollutant detector, GPS sensor, Temp & Humidity)
- Cloudino (IoT broker and sensor)
- Mobile Alerts





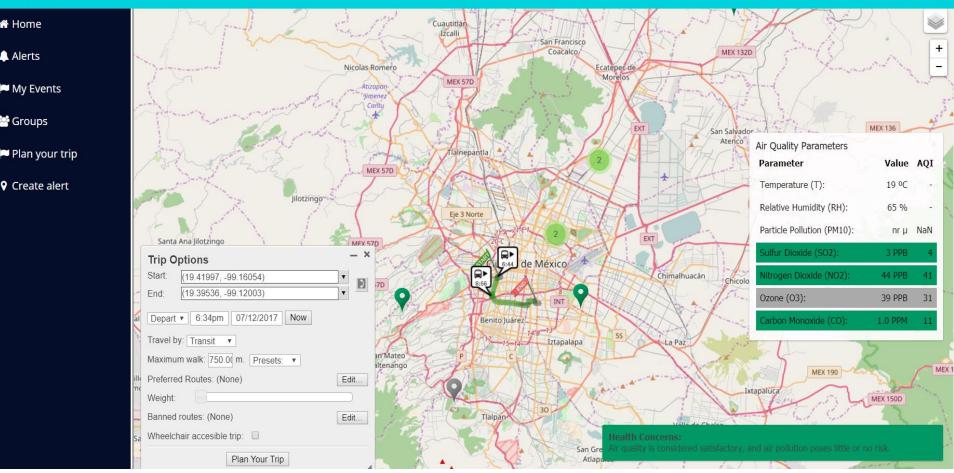
### Architecture



### **Overview**

#### Smart Cities

Blanca Vázquez







### **Statistics**

#### Smart Cities

#### 🖀 Home

#### 🎮 Plan my trip

- 😵 Earthquake information
- 🐸 Subscription to Groups
- 🔒 Alerts
- 📶 Statistics

#### Statistics - Historical Data

Display a complete visualization of historical data collected by 47 Air Quality stations distributed along Mexico City since January 2017. Review the behaviour of Air Quality conditions as a time-series sequence according to an specific pollutant, station and an overview of the chosen pollutant across all the stations.

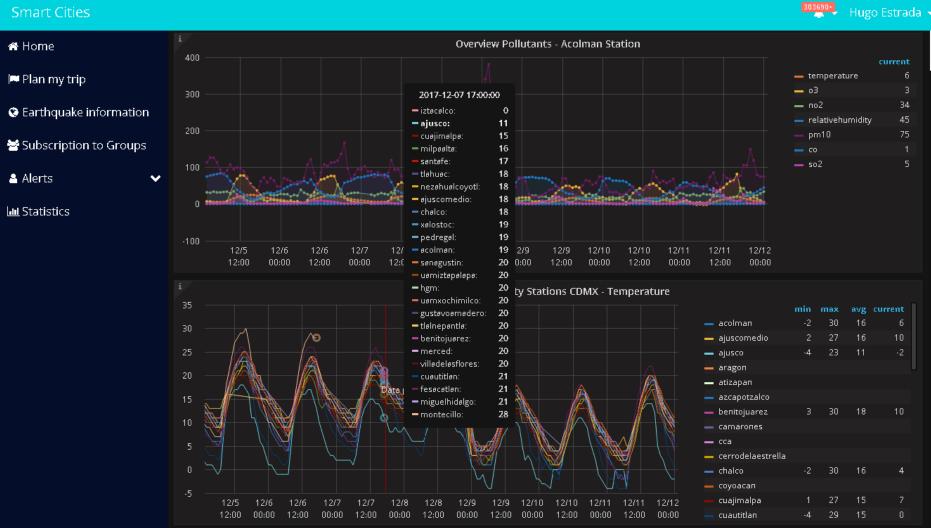




303690+







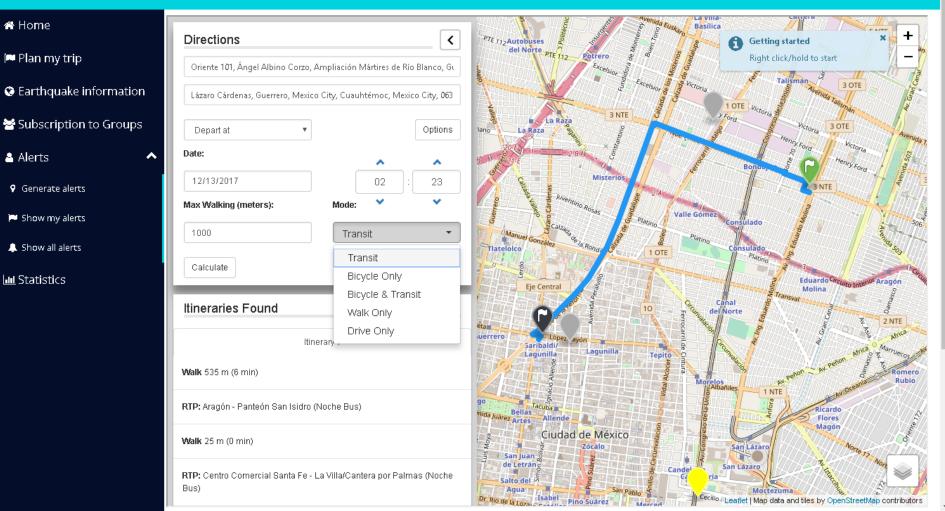


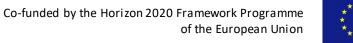


### **Route Planning**

#### Smart Cities

Hugo Estrada 👻





### **Route Planning: Vehicle + Bycicle\***

#### Smart Cities

12

Hugo Estrada 👻

Home	Directions	
Plan my trip	Elektra, Telurio, Valle Gómez, Mexico City, Cuauhtémoc, Mexico City, Of	
Earthquake information	Moras, Centro Urbano Presidente Alemán, Benito Juárez, Mexico City, 0	
Subscription to Groups	Leave Now	
Alerts 🔨	Max Walking (meters): Mode:	Av. Ejercho Nacional Marine Anna Anna Anna Anna Anna Anna Anna An
Generate alerts	10 Bicycle & Transit •	Horaco Férico
Show my alerts	Calculate	Paseo de la Reform
Show all alerts	Itineraries Found	Jordin: Solutions
Statistics	Itinerary 1 Itinerary 2 Itinerary 3	Panteón Civil de Dolores
	Bicycle 80 m (0 min)	observatorie
	Walk 81 m (0 min)	
	RTP: Reclusorio Norte - Metro Hidalgo/Alameda Central	San Antonio Eje 6 Sur
	Walk 444 m (5 min)	SP SUR S Compared S SUR
	RTP: Circuito Bicentenario (Noche Bus)	Av. del Rosal SP
	Walk 56 m (0 min)	S de Mayo

\* ECOBICI: 480 Bike Stations throughout 55 neighborhoods, 6,800 bycicles (Electric and traditional.

Co-funded by the Horizon 2020 Framework Programme of the European Union



### **Health Profile**

Smart Cities	Busseller Hugo Estrada	
🖀 Home	Health profile	
🍽 Plan my trip	Register / Edit health data (Data marked with * are required)	
😵 Earthquake information	The objective of Green Route is to help the final user to determine the best route to follow to reach a destination, taking into account your	
🞽 Subscription to Groups	health condition. Please, we invite you to indicate your current health status, this information will be used to generate a route according you health condition.	
🛓 Alerts 📃 🔨	Health state	
🕈 Generate alerts	Asthma	
🍽 Show my alerts	Asthma level	
🌲 Show all alerts	Severe persistent asthma	
Lul Statistics	<ul> <li>Symptoms of a cough, wheeze, chest tightness or difficulty breathing continuously.</li> <li>Severely limit daily physical activities</li> <li>Nighttime symptoms frequently</li> <li>Moderate persistent asthma</li> <li>Mild persistent asthma</li> <li>Mild intermittent asthma</li> </ul>	
	Cancel Save	



Smart Cities		Hugo Estrada 👻
🖀 Home	Health profile	
🍽 Plan my trip	Register / Edit health data (Data marked with * are required)	
Earthquake information	The objective of Green Route is to help the final user to determine the best route to follow to reach a destinat	ion, taking into account your
🞽 Subscription to Groups	health condition. Please, we invite you to indicate your current health status, this information will be used to g health condition.	generate a route according you
🛓 Alerts 📃 🔨	Health state	
🕈 Generate alerts	Asthma	T
🍽 Show my alerts	Asthma level	
🌲 Show all alerts	<ul> <li>Severe persistent asthma</li> </ul>	
I <u>₩</u> Statistics	<ul> <li>Moderate persistent asthma</li> <li>Symptoms of a cough, wheeze, chest tightness or difficulty breathing daily</li> <li>Symptoms interfere with daily activities</li> <li>Nighttime symptoms 5 or more times a month</li> <li>Mild persistent asthma</li> <li>Mild intermittent asthma</li> </ul>	
	Cancel	Save



\*

Ŧ

Smart Cities	100600 Hugo Estrada 👻	
🛪 Home 📙	Health profile	
🍽 Plan my trip Re	egister / Edit health data (Data marked with * are required)	
G Farthquake information	he objective of Green Route is to help the final user to determine the best route to follow to reach a destination, taking into account your	
	health condition. Please, we invite you to indicate your current health status, this information will be used to generate a route according you health condition.	
🔺 Alerts 🔥 🔥	ealth state	
♥ Generate alerts	Asthma	
🝽 Show my alerts 🛛 🕹 As	sthma level	
🌲 Show all alerts	Severe persistent asthma	
Lud Statistics	<ul> <li>Moderate persistent asthma</li> <li>Mild persistent asthma</li> <li>Symptoms of a cough, wheeze, chest tightness or difficulty breathing three to six times a week</li> <li>Attacks interfere with daily activities.</li> <li>Nighttime symptoms three to four times a month</li> <li>Mild intermittent asthma</li> </ul>	



Ŧ

......

Smart Cities	Hugo Estrada 👻	
🖀 Home	Health profile	
🍽 Plan my trip	Register / Edit health data (Data marked with * are required)	
😵 Earthquake information	The objective of Green Route is to help the final user to determine the best route to follow to reach a destination, taking into account your	
🞽 Subscription to Groups	health condition. Please, we invite you to indicate your current health status, this information will be used to generate a route according you health condition.	
🛓 Alerts 📃 🔨	Health state	
<b>9</b> Generate alerts	Asthma	
🍽 Show my alerts	Asthma level	
🌲 Show all alerts	<ul> <li>Severe persistent asthma</li> </ul>	
<b>Lu</b> Statistics	<ul> <li>Moderate persistent asthma</li> <li>Mild persistent asthma</li> <li>Mild intermittent asthma</li> <li>Symptoms of a cough, wheeze, chest tightness or difficulty breathing less than twice a week</li> <li>Do not interfere with normal activities</li> <li>Nighttime symptoms less than twice a month</li> </ul>	
	Eancel Save	



Ŧ

......

## Trials

- **ITESM CEM Transportation (Transportec)**
- Public Transportation



### **Transportec, some numbers**

### Zones

North	7
South	2
East	7
West	2
Satélite	4

### Routes

More tan 30 routes that cover the vecinity of Mexico State and some areas of Mexico City. FIWARE GE SmartSpot\* + Cloudino To track routes:

- 1. Environmental information
- 2. Realtime Location of buses
- 3. Bus usage statistics



# **Trials: Public Transportation**

- Install SmartSpots and Cloudinos in at least 5 different bus routes.
- Collect:
  - Environmental Information (pollutants)
  - User mobility tendencies (drop-off locations)
  - Bus use (Average users per; trajectory, stops, avg speed, etc)
- Data Analysis:
  - Environmental effects on transportation use
  - Stop efficiency
  - Additional Modes of transportation (Bycicle, walk distances, etc)





### Questions



# Thank you

- Dr. Nestor Velasco Bermeo
- nestorvb@itesm.mx
- www.fiwaremexico.org



